Bristol Arena







Presentation

- The planning applications: what they involve
- What has changed since the pre-application consultation
- Transport Assessment
- Environmental Statement

Questions









Location








The site





















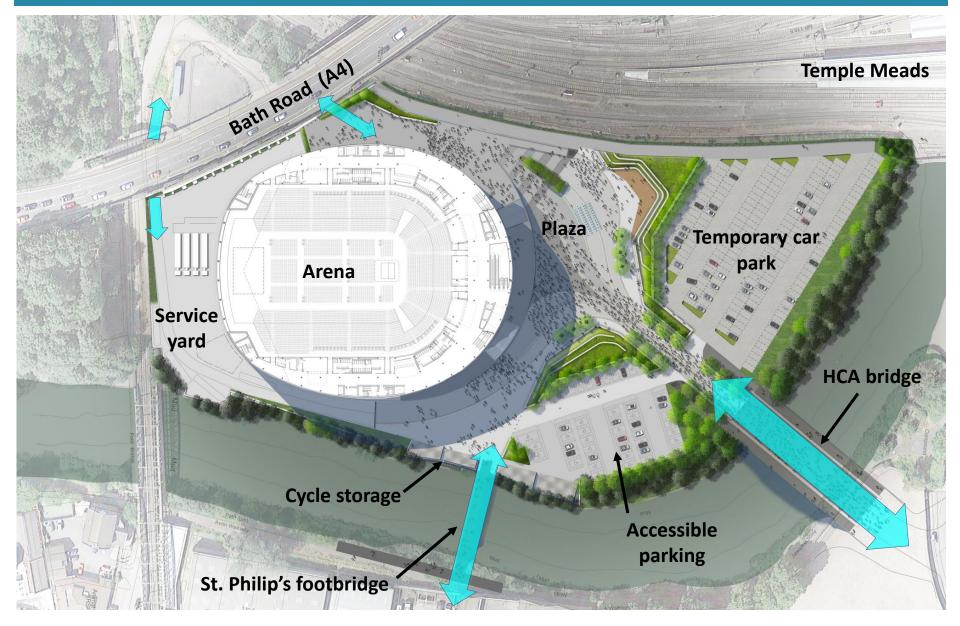
Bristol Arena: The full planning application







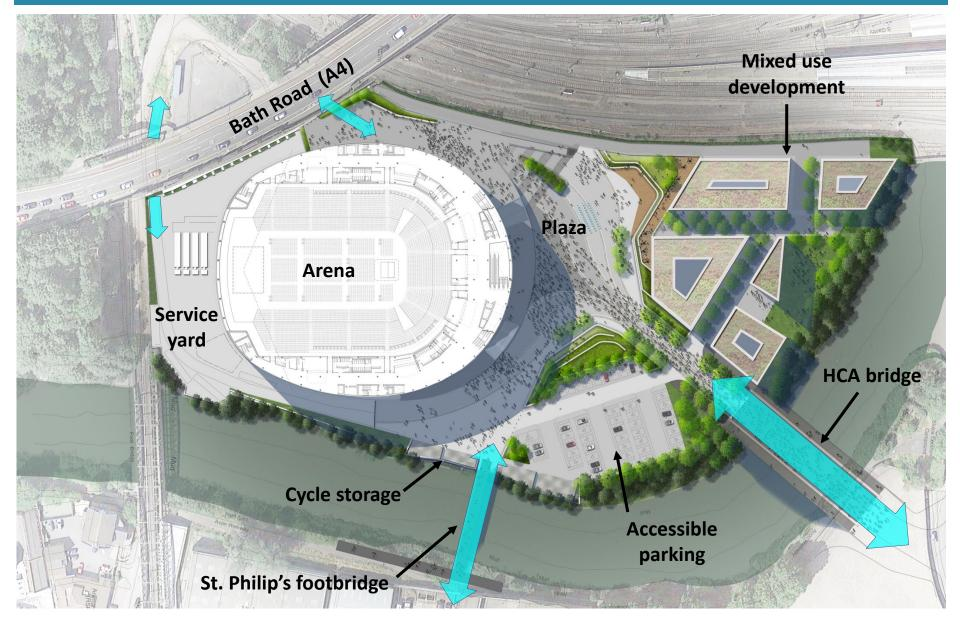
Bristol Arena: The full planning application







Bristol Arena: The outline planning application





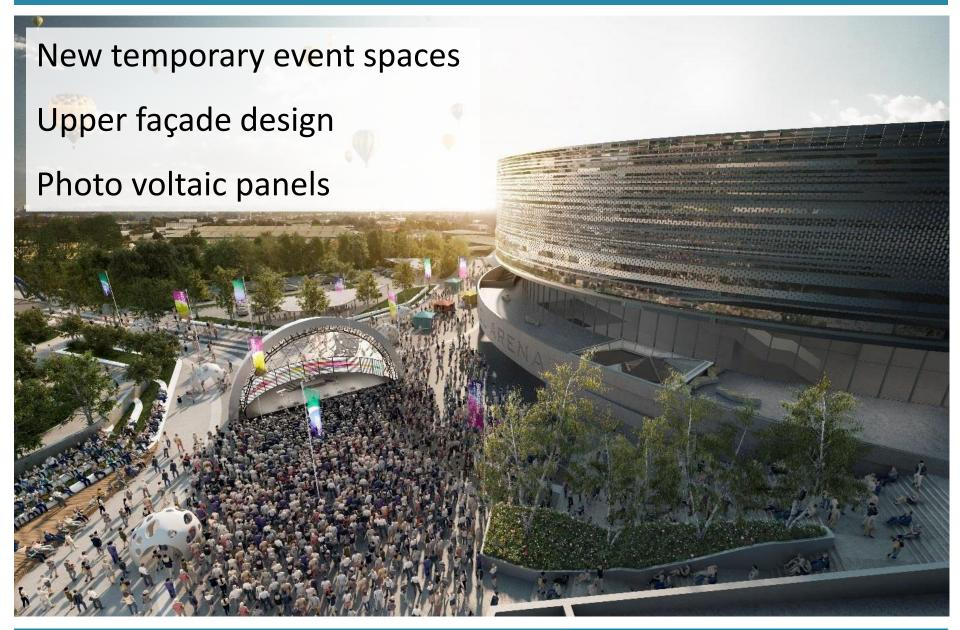


Outline planning application

- In the region of 19,000sqm mixed use development:
 - > 1,400sqm retail (use classes A1/A3)
 - > 8,200sqm offices (use class B1)
 - > 9,400sqm residential uses (class C3)
- Affordable housing provision
- New hard and soft landscaping, including new public realm riverside planting











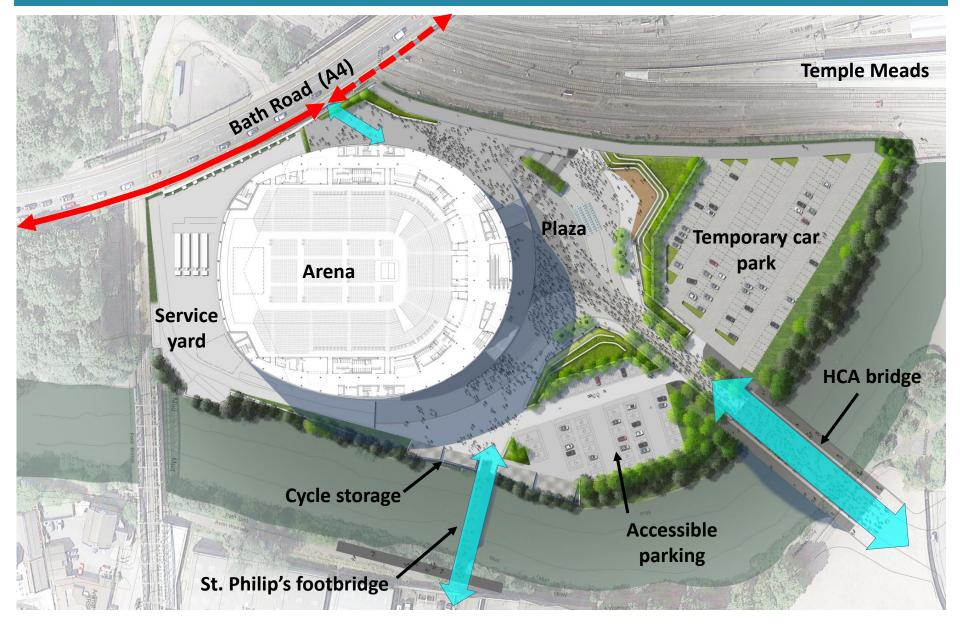
Transport

- Park and Ride services for events of 9,000+ spectators (threshold was 10,000)
- Shuttle service from Bristol Temple Meads to Parkway for 12,000 capacity events
- Event management: travel plan identifies how visitors will travel to and from the venue safely
- Cycling and walking provision






Bristol Arena: Transport changes – cycling and walking provision








Bristol Arena: Transport changes – cycling and walking provision







Bristol Arena: Transport changes – cycling and walking provision







Bristol Arena: Transport changes – cycling provision



More than 250 cycle parking spaces (increase from 200)







Ongoing work

- Management of visitor parking in residential areas
- Drop-off points for people with limited mobility
- Promotion of sustainable travel options
- Public art and local artists
- Cycle ramp from A4 to the Plaza
- Convenience of access from Temple Meads Station
- Development uses on Arena Island
- Ongoing liaison with bus and rail operators about additional and later services





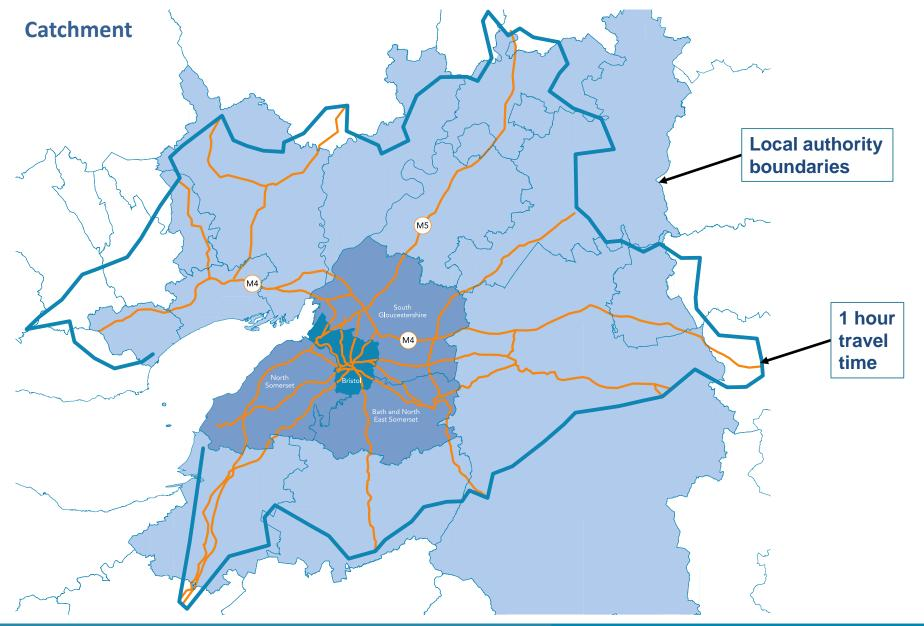
Transport Assessment: Approach

- Estimated:
 - likely audience for arena events
 - travel catchment
 - mode of transport
- Data from Leeds Arena, Manchester's MEN Arena and the Nottingham Arena
- A worst case scenario: 80% of visitors within an hour journey time travelling by car - robust approach
- Assessed impact on transport network with & without mitigation





Bristol Arena: Transport Assessment



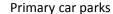




Bristol Arena: Transport Assessment

Parking





- 1. Cabot Circus
- 2. Broadmead
- 3. Queen Charlotte Street
- 4. Prince Street
- 5. The Grove/Mud Dock
- 6. Millennium Square
- 7. Nelson Street
- 8. Redcliffe Way/Portwall Lane
- 9. Temple Meads
- 10. The Galleries

Secondary car parks

- 11. The Grand
- 12. Trinity Centre
- 13. Lower Guinea Street
- 14. Redcliffe Parade
- 15. Travelodge
- 16. Temple Gate
- 17. Bedminster NCP

Walking routes 10 minutes

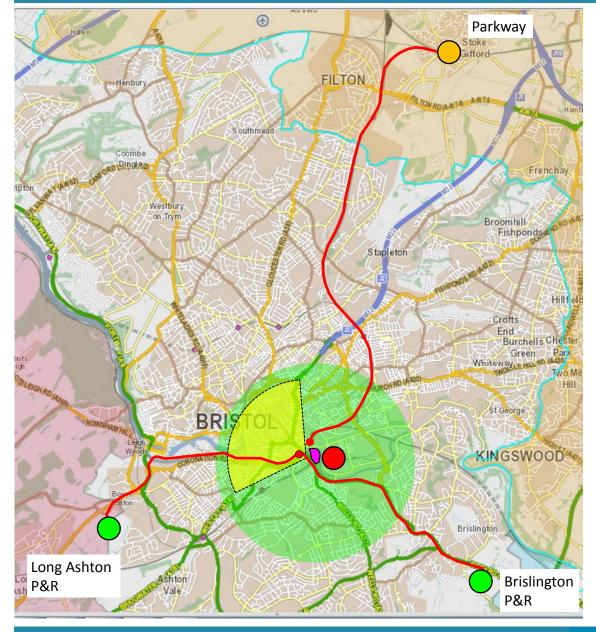


6,500 spaces within 20 mins walk





Bristol Arena: Transport Assessment – proposed measures



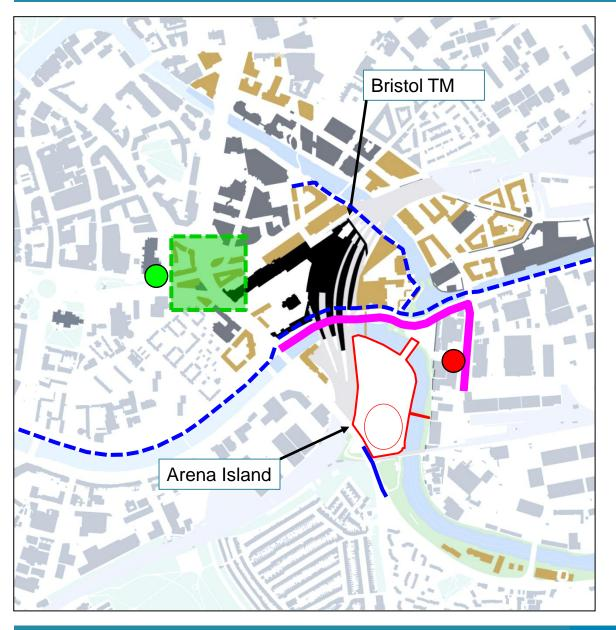
- Arena Island
- Park & Ride services from Brislington & Long Ashton P&R for events of 9,000+ spectators
- Extra 'shuttle' trains between
 Temple Meads & Bristol Parkway
 for 12,000 capacity events
- Coach drop off and pick-up area on Albert Road
- Financial contribution to set up costs of new /extended parking controls (Area TBC)
- New & improved way-finding to Arena Island from main car parks
 - Comprehensive travel info on the arena website & a parking app developed by Bristol City Council







Bristol Arena: Transport Assessment – proposed measures



- Coach drop off & pick-up area on Albert Road
- Park & Ride & Metrobus stop
- Temporary road closure of
 Cattle Market Rd & Albert Rd
 between Stanhope St &
 Feeder Rd for large events on
 weekday & Saturday evening
- New pedestrian / cycle linkfrom Arena Terrace to3 Lamps Junction
- Pedestrian & cycling routes delivered by other projects
- Temple Gate improvements

Enhanced bus services: discussions with operators

Additional & later trains: options being investigated







Bristol Arena: Environmental Statement

- Sections on:
 - visual impact
 - sustainability
 - transport
 - noise
 - lighting
 - heritage impact
 - air quality
 - construction management
 - flooding and drainage
 - Ecology



Identifies appropriate mitigation measures







Key conclusions

- Impacts resulting from the development will not be significant in light of the mitigation measures proposed.
- The development's sustainability aspects in terms of utilising a Brownfield site, a location that maximises transport modes other than the car and 'green' credentials such as renewable energy, BREEAM, recycling, and new social and economic facilities, was found to be significantly beneficial.





Bristol Arena: Further information and next steps

- Details of full and outline planning proposals available online: <u>www.bristoltemplequarter.com/arenaconsultation</u>
- Documents in all libraries. Exhibition in Central Library.
- Planning Application nos:
 - Full Planning application number is 15/06069/F.
 - Outline application number is 15/06070/P
- Can comment online and in writing deadline 11 Jan 2016
- Applications considered by planning committee March 2016
- Work is anticipated to start on site in Spring 2016, with the arena opening in 2018





Questions?







Extra slides





